PART 5 - ROAD REVENUE AND SEWER EXPANSION FINANCIAL STRATEGY

Tuesday June 8, 2021

RECAP

- PART 1 ROADS: LONG TERM NEEDS AND PLANNING
- PART 2 ROADS: FUNDING NEEDS AND REVENUE OPTIONS
- PART 3 CAPITAL PROJECTS: COMPREHENSIVE CIP / "CRAMP"
- Sewer Survey and expert panel: Need for sanitary sewer in underserved, high density, older neighborhoods for community health, safety and welfare
- PART 4 CAPITAL PROJECTS: FUNDING





COMMUNITY WIDE IMPACTS

Road Revenue applied to local road network; township wide, paid by all users

- Annual revenue covers life cycle cost of all road miles in Township
- Preventive Maintenance for 30-40 years
- Reconstruction around 35 years
- Catch up on road beyond useful life (poor or failed condition)

Allows General Funds currently spent on roads to be reallocated for other priorities and needs throughout the Township

• Examples: technology, parks, economic development preparedness, non-motorized, additional staff expertise, broadband, comprehensive utility projects, etc.

COMMUNITY WIDE IMPACTS

Health, Safety and Welfare

- Septic systems not intended to be long-term solution in urban areas
- Nonpoint source pollution, not treated
- Dry wells are no longer in code (62% of systems currently in Osh), must replace if fails
- Percolates to groundwater aquafers, source of ALL drinking water in area

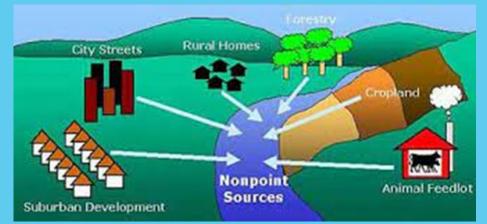
Economic Development

- New Roads (example: south of W Main, 9th to 10th)
- Availability of public utilities and quality infrastructure

Balancing Different Needs, Rural and Urban

Financial Stewardship for all Township funds

- Protecting investment in many community assets
- Proactive response for proper planning and coordination



OUTLINE

- Road Revenue Options: Community Wide SAD or Millage
- Sewer Expansion Projects:
 - USDA loan overview
 - Mix of funding sources for repayment
- Given road revenue amount, consider general fund contribution to sewer and unallocated for other priorities





ROAD REVENUE OPTIONS

Road Millage

- Based on taxable value
- Larger Share Divide
- Board Initiated

Community Wide SAD

- Flat fee for every parcel
- Board Initiated with potential blocking petition

Annual cost for avg single family household taxable value	\$750K	\$1M	Residential Share	Comm/Ind/ Other Share
Millage (favored in survey 72.5%)	\$84	\$112	60%	40%
Community Wide SAD	\$109	\$146	92 %	8%





Road Commission of Kalamazoo County

USDA LOAN OVERVIEW - BACKGROUND

Project schedule

- Start research approximately 2010
- May 2016 start USDA RD application process
- Qualify for poverty interest rate based on percent of failed systems & out of compliance (>51%)
- Did not meet MHI for grant funds
- Interest rate at or below Phase I 2.375% Phase II 2.215%
 - Current 2021 Q2 1.375%
- Loan through sale of federal bonds guaranteed purchased by USDA





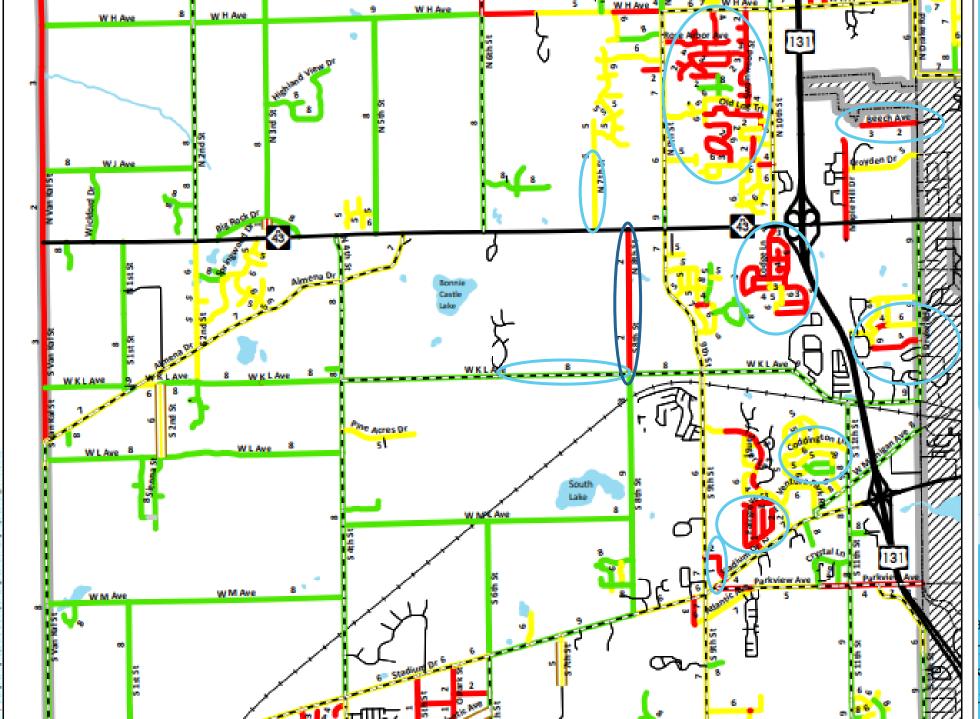
USDA LOAN OVERVIEW - FINANCING

- Conducive for larger project less administration, less disruption, economies of scale (aka buying in bulk), improved overall design of system with less legacy costs
- Cash flow can complete more at once (majority poor roads, high concentration of urban land use without sewer)
- Longer term 40 years (i.e., smaller payments)
- Best interest rate for municipalities and residents
- Proactive planning gives these opportunities
- Annual repayment Principal & Interest = \$1,050,000.00
- No prepay penalty





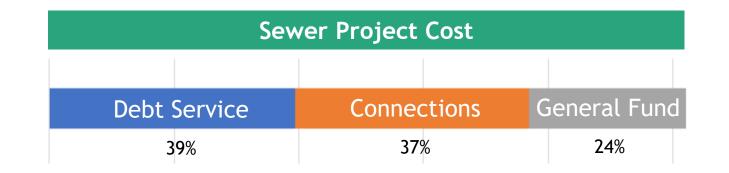




id nmission Calamazoo inty

MIX OF FUNDING SOURCES FOR REPAYMENT

- Public Connection Cost
- Surcharge
 - AKA Debt Service
- General Fund Contribution



2021- ADD ROAD REVENUE

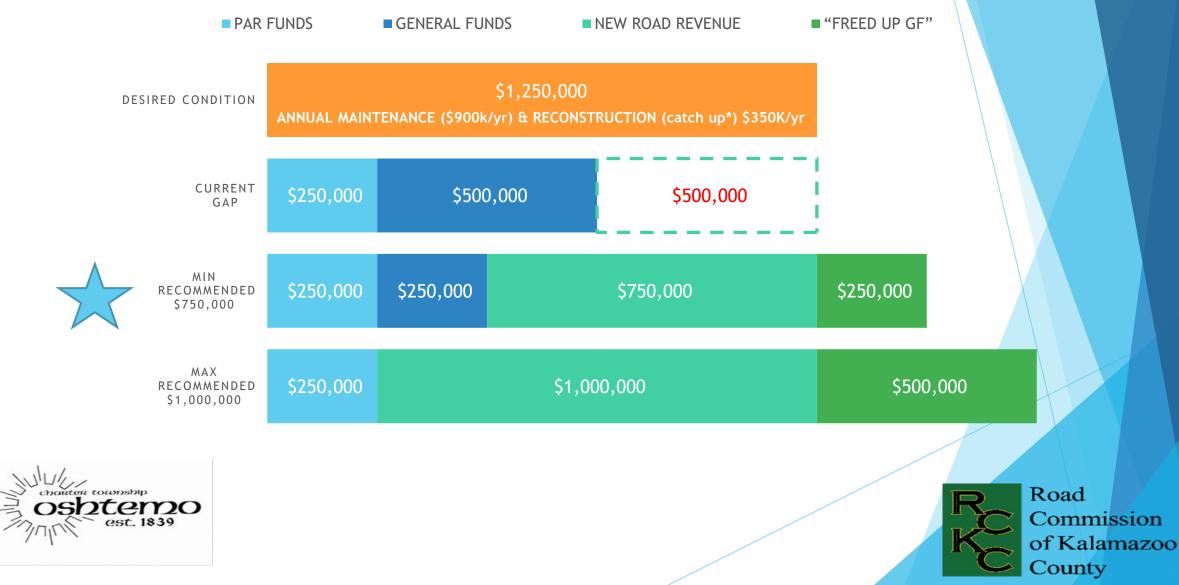


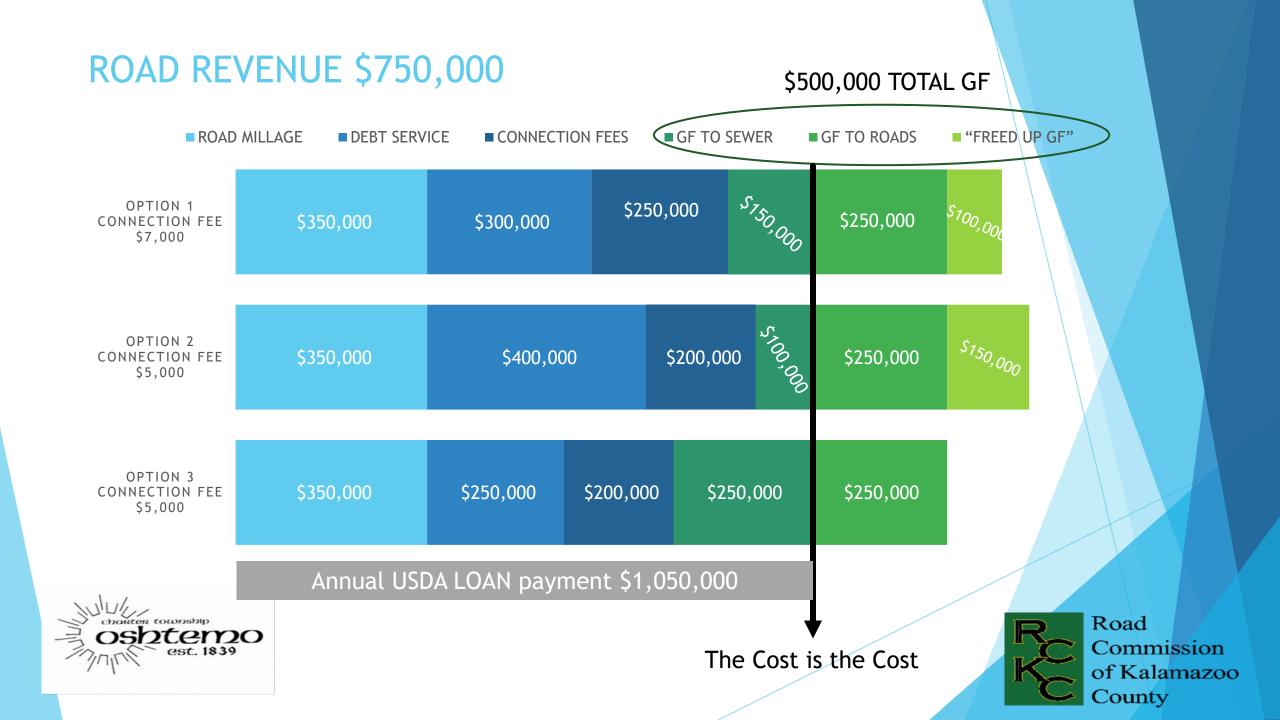
2020



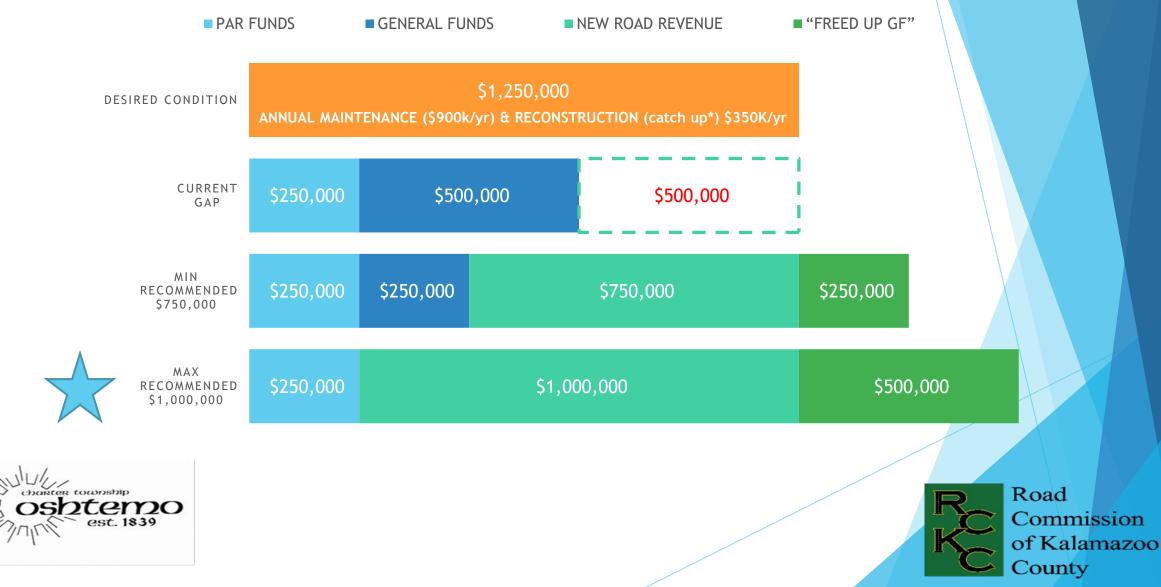
Road Commission of Kalamazoo County

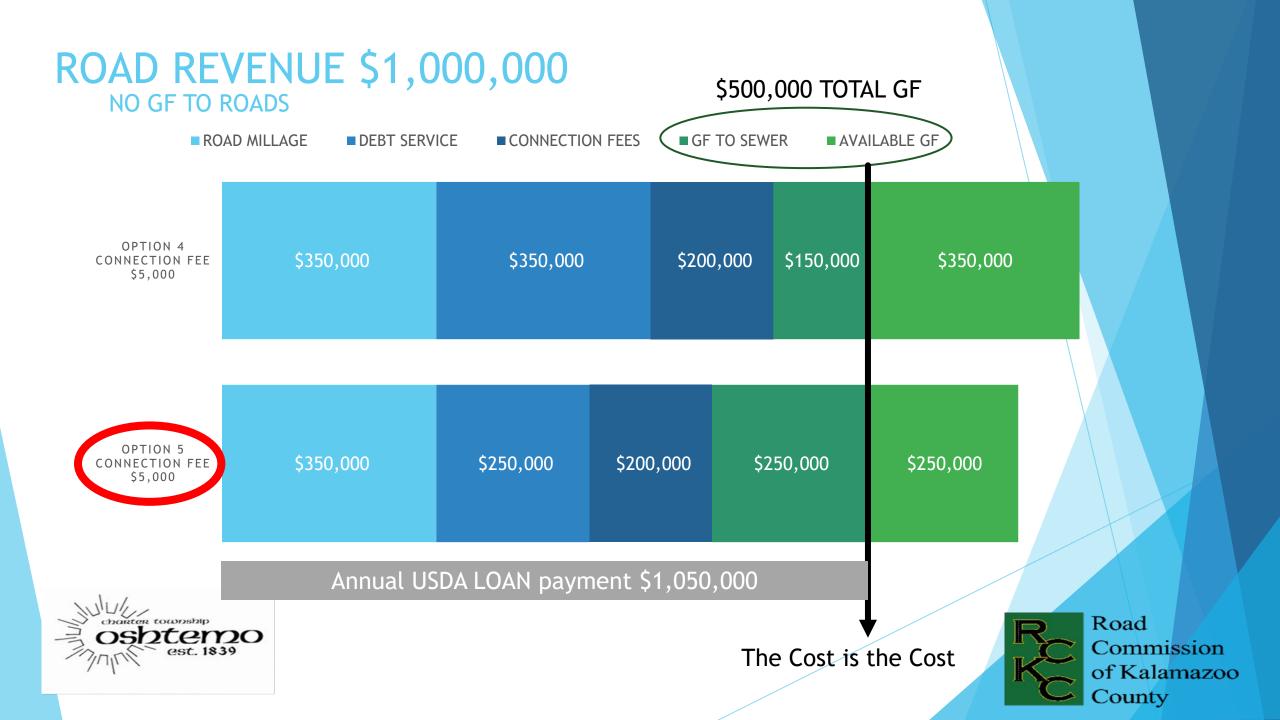
DESIRED ROAD CONDITION \$1,250,000 ANNUALLY





DESIRED ROAD CONDITION \$1,250,000 ANNUALLY





		ROAD MILLAGE	DEBT SERVICE	■ CON	INECTION FEES	GF TO SEWER	AVAILABLE GF	
OPTION CONNECTIO \$5,000	N FEE 📘	\$350,000	\$250	,000	\$200,000	\$250,000	\$250,000	
		IMATE with AVG TA	X Reside		esident in USD	A Current	All Residents (no)

USDA Phase 1&2 (finance connection)	Phase 1&2 (connection paid in full)	Residents with Sewer Service	public sewer)
\$9.33	\$9.33	\$9.33	\$9.33
\$3.75	\$3.75	\$3.75	
\$18.34	(paid in full)		
\$33.00	\$33.00	(no change)	
\$63.41			
	USDA Phase 1&2 (finance connection) \$9.33 \$3.75 \$18.34 \$33.00	USDA Phase 1&2 (finance connection)Phase 1&2 (connection paid in full)\$9.33\$9.33\$9.35\$3.75\$3.75\$3.75\$18.34(paid in full)	USDA Phase 1&2 (finance connection)Phase 1&2 (connection paid in full)Residents with Sewer Service\$9.33\$9.33\$9.33\$9.35\$9.33\$9.33\$3.75\$3.75\$3.75\$18.34(paid in full)(no change)\$33.00\$33.00\$100 change)





Road Commission of Kalamazoo County

Directive to CIC

Road Millage or SAD?

How Much, \$750,000 or \$1,000,000?

Connection Fee amount? \$5,000

General Fund Amount to Sewer Expansion Projects?