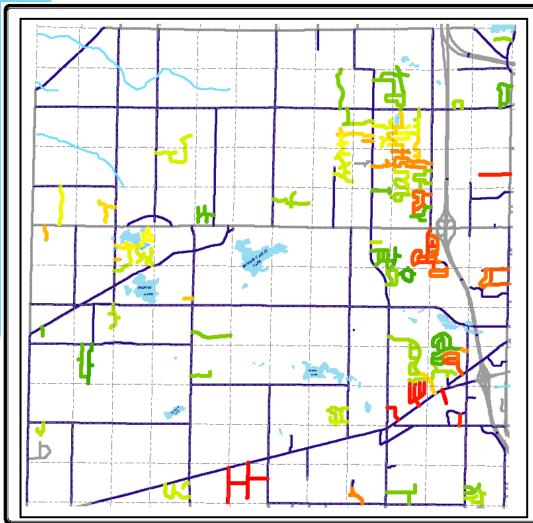
CAPITAL PROJECTS:

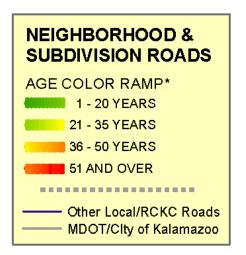
Long Term Planning

PART 3


Tuesday May 11, 2021

Recap: aging roads





*Age of road is presumed to be similar to the date of the recorded subdivision. This illustration is further supplemented by institutional memory an anadotal opinion of Oshtemo and Road Commission personnel.





Road Commission of Kalamazoo County

3801 E. Kilgore Road Kalamazon, MI 49001 (269) 381 3171 Pax (269) 381-1760

OUTLINE

- How do we coordinate Road Reconstruction with other infrastructure needs
 - Effective fiscal management
 - Implementation (timing and coordination)
 - Making current policy most effective
- What is our "Infrastructure" Capital Improvement Plan?
- Review various plan "components"
- Complete Right-of-way Asset Management Program (CRAMP)
 - Effective project planning
 - Coordinate multiple assets
 - Appropriately leverage multiple revenue streams
 - Model for any future projects

CAPITAL IMPROVEMENT PLANS for INFRASTRUCTURE

► The plan provides a working blueprint for sustaining and improving the community's infrastructures. It coordinates strategic planning, financial capacity, and physical development.

"A CIP stands at the epicenter of a government's Planning, Public Works, and Finance departments."

- Systematically evaluates competing demands for resources based on a prioritization matrix reflecting communitydeveloped long-term goals and objectives
- Links strategic and comprehensive plans with fiscal capacity

(https://opengov.com/article/capital-improvement-plans-101)





Various Capital Infrastructure Plans

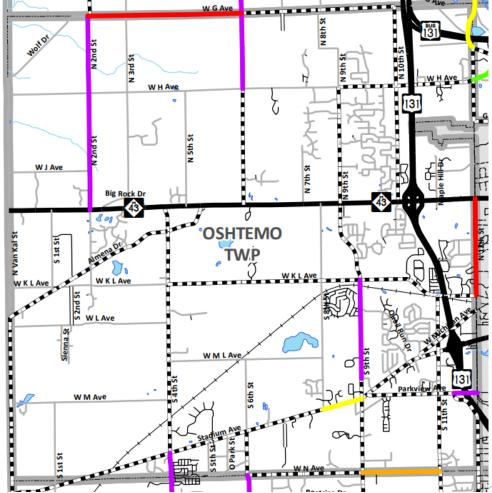
- PASER map road conditions
- RCKC Capital Improvement plan 2021-2025
- SAW Grant Yearly Sanitary Sewer Maintenance Projects
- Streetlight LED Conversions
- GO! Green Oshtemo Plan (Parks, Recreation, nonmotorized transportation and conservation)
 - KATS regional (Ex: fruitbelt trail)
- Illustrative lists 2022-2026 sewer, water
- Exploration of Fire Station Facility Needs





RCKC CIP 2021-2025

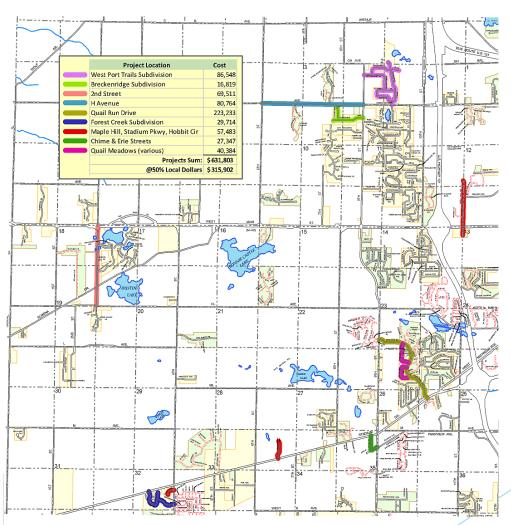








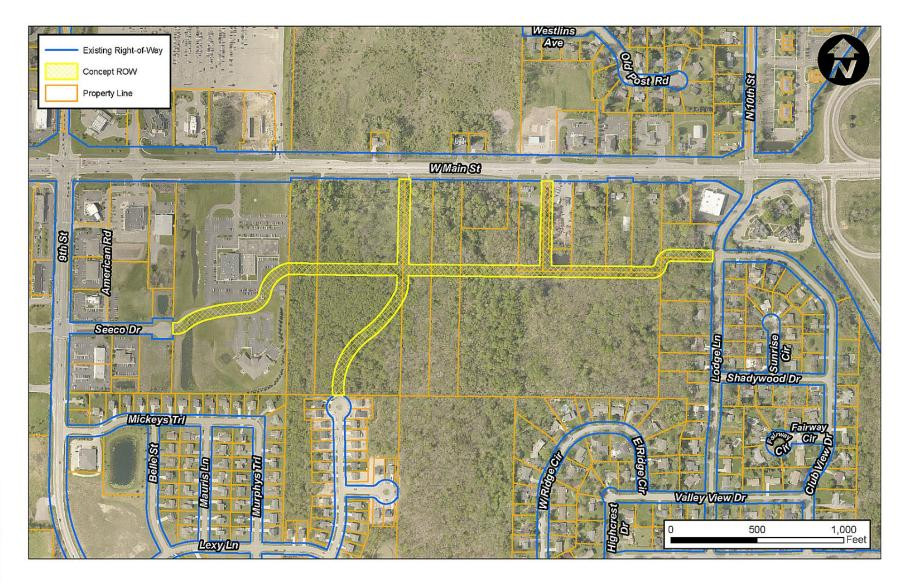
Oshtemo Roadway CIP 2021



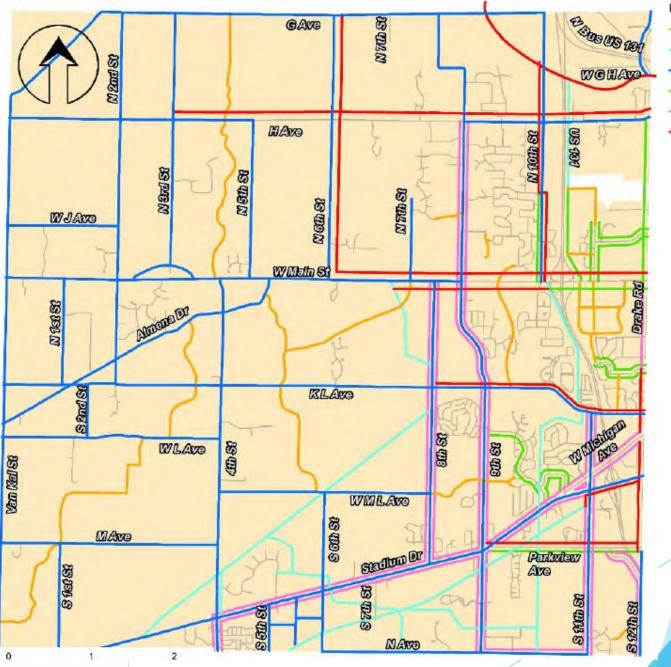




West Main - Corridor Vision



Nonmotorized Transportation Network



Facility Type

- Conceptual Nonmotorized Link
- Connector Trail
- Paved Shoulder/Bike Lane
- Sidewalk
- Six Foot Shared Use Path
- Ten Foot Shared Use Path





Non-Motorized Projects 2021 CIP Update

Charter Township of Oshtemo Kalamazoo Co., Michigan

Non-Motorized Projects

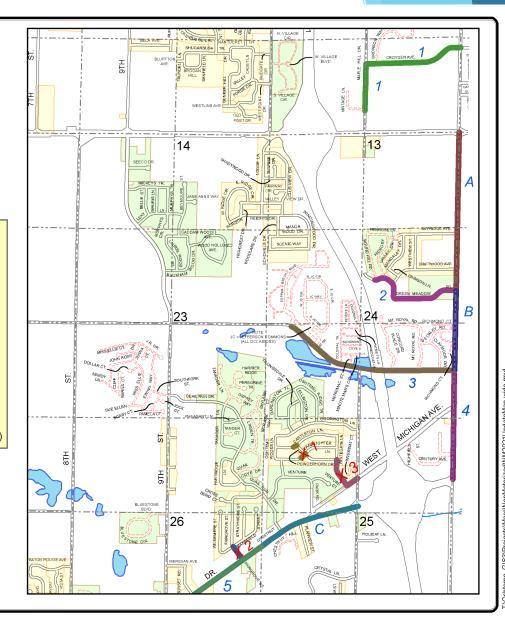
- A Drake Rd TAP north, 6-ft & 10-ft CARRYOVER
- B Drake Rd Safety Grant, 10-ft CARRYOVER
- C Stadium Dr TAP, 6-ft; both sides CARRYOVER
- X1 Fairlane Connector (Sewer Related)
 - X2 Whitegate Farms Ext (Sewer Related)
- X3 Whitegate Ln Connector (Sewer Related)
- 1 Maple Hill & Croyden (5-ft 1-side, east & south)
- 2 Green Meadow Rd (6-ft; 1-side, north)
- 3 KL Ave (10-ft, north side) MDOT Bridge (2024)
- 4 Drake Rd TAP south, 10-ft (Amtrak Issue)
 - 5 Stadium Dr, 8th to 9th; 6-ft, north side (DDA Project)





This map is for reference purposes only. While it is intended to be an accurate graphic representation, its accuracy cannot be guaranteed. Any conclusions or information derived from this map are at the users sole risk.





County

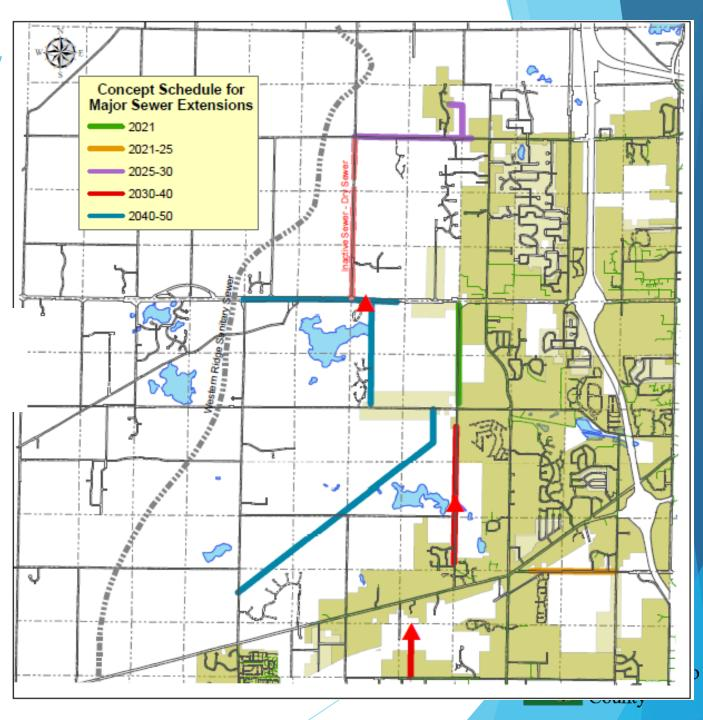
ion

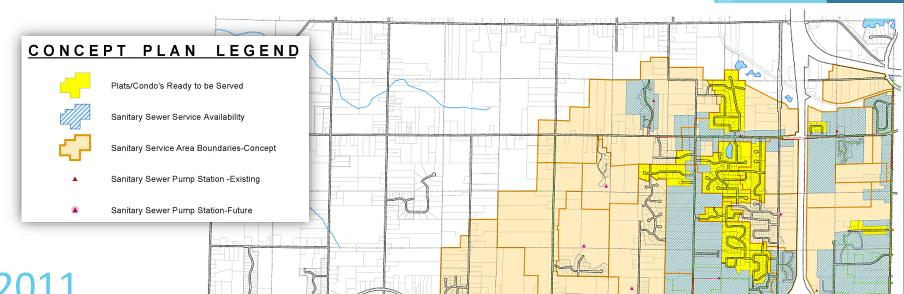
Major Sanitary Sewers (30-yr plan)

Future Sewer Pump Station
Sanitary Sewer Available

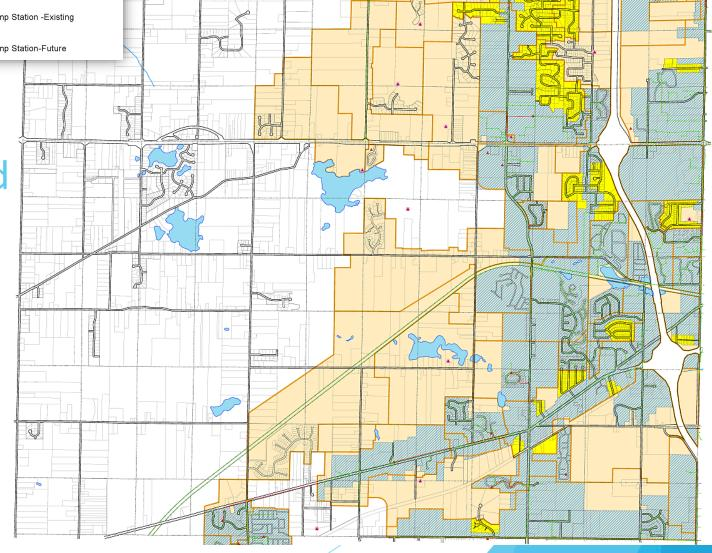
Future Sewer Availibility (with USDA Extensions)







2011 Sewer-shed

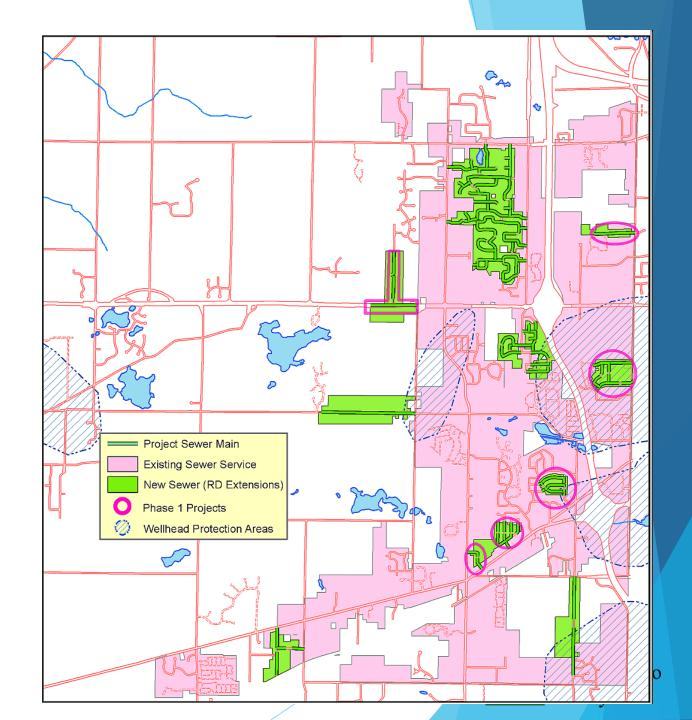




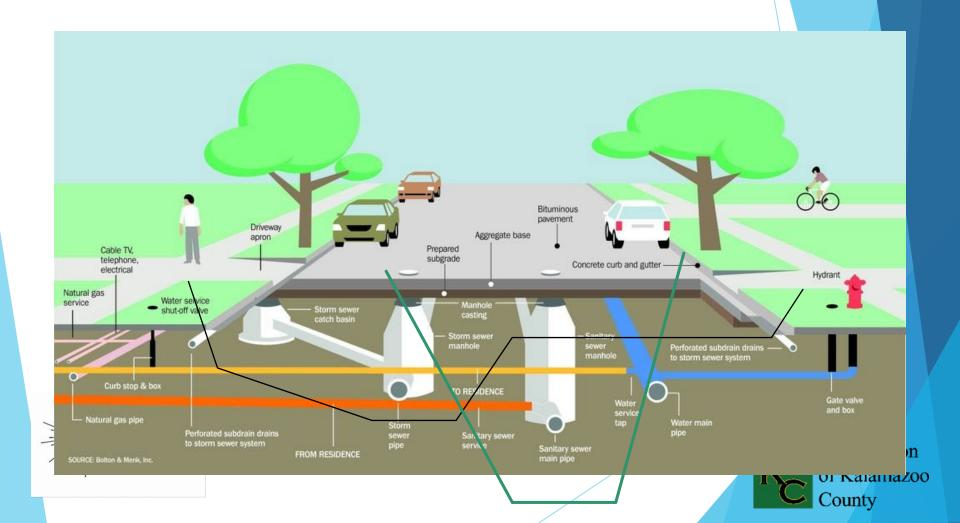
USDA - Rural Development Financing

Initial Application for Grant/Loan Funding March 2017





Complete Right-of-way Asset Management Program (CRAMP)









the Public ROW is a "CRAMP'ed" space to...

- Merge all plans, address all assets in comprehensive project
 - Sewer
 - Water
 - Streetlights
 - Non-motorized
 - Roads
 - External/Private Utilities (broadband, gas, electric, etc.)

Important to consider all assets, even the ones under the pavement: "...measures could include rescheduling and coordinating projects to maximize value and minimize disruptions and cost to the public...."





More Comprehensive! More Coordination! More Partnerships!

- Multiple capital assets
- Multiple revenue streams
 - Roadway "PAR"
 - General Funds
 - Special Assessment Districts
 - Millage (Voted & Adopted)
 - Tax Increment Financing (TIF)
 - Grants/Loans/Dedications
 - Safety, Transportation Alternatives, Recreation, Subsidized Loans, Poverty/Disadvantaged/Social-Justice, Private Projects/Land Development





Vision - Preparedness - Needs - Opportunity Awareness - Emerging Challenges = CIP

- Example project S 11th St, Parkview to N Ave
 - City Transmission Water Main
 - Oshtemo Sewer Extension
 - Non-Motorized / Bicycle Commuter
 - Pavement Rating
- N 2nd Street West Main to G Ave
 - RCKC 2025 Mill/Overlay/Shoulder Widen
 - ▶ GO! Green Plan paved shoulder/bike lanes
 - Water main illustrative plan installation 2030-2040





Thank you - Questions



